Extension-related Miocene calc-alkaline magmatism in the Apuseni Mountains, Romania : origin of magmas

Autor(en): Rou, Emilian / Seghedi, Ioan / Downes, Hilary

- Objekttyp: Article
- Zeitschrift: Schweizerische mineralogische und petrographische Mitteilungen = Bulletin suisse de minéralogie et pétrographie

Band (Jahr): 84 (2004)

Heft 1-2: Geodynamics and Ore Deposit Evolution of the Alpine-Carpathian-Balkan-Dinaride Orogenic System

PDF erstellt am: 19.09.2024

Persistenter Link: https://doi.org/10.5169/seals-63744

Nutzungsbedingungen

Die ETH-Bibliothek ist Anbieterin der digitalisierten Zeitschriften. Sie besitzt keine Urheberrechte an den Inhalten der Zeitschriften. Die Rechte liegen in der Regel bei den Herausgebern. Die auf der Plattform e-periodica veröffentlichten Dokumente stehen für nicht-kommerzielle Zwecke in Lehre und Forschung sowie für die private Nutzung frei zur Verfügung. Einzelne Dateien oder Ausdrucke aus diesem Angebot können zusammen mit diesen Nutzungsbedingungen und den korrekten Herkunftsbezeichnungen weitergegeben werden.

Das Veröffentlichen von Bildern in Print- und Online-Publikationen ist nur mit vorheriger Genehmigung der Rechteinhaber erlaubt. Die systematische Speicherung von Teilen des elektronischen Angebots auf anderen Servern bedarf ebenfalls des schriftlichen Einverständnisses der Rechteinhaber.

Haftungsausschluss

Alle Angaben erfolgen ohne Gewähr für Vollständigkeit oder Richtigkeit. Es wird keine Haftung übernommen für Schäden durch die Verwendung von Informationen aus diesem Online-Angebot oder durch das Fehlen von Informationen. Dies gilt auch für Inhalte Dritter, die über dieses Angebot zugänglich sind.

Ein Dienst der *ETH-Bibliothek* ETH Zürich, Rämistrasse 101, 8092 Zürich, Schweiz, www.library.ethz.ch

http://www.e-periodica.ch

Extension-related Miocene calc-alkaline magmatism in the Apuseni Mountains, Romania: Origin of magmas

Emilian Roşu¹, Ioan Seghedi², Hilary Downes³, David H. M. Alderton⁴, Alexandru Szakács², Zoltan Pécskay⁵, Cristian Panaiotu⁶, Cristina Emilia Panaiotu⁶ and Liviu Nedelcu¹

Abstract

The Miocene magmatism of the Apuseni Mountains in the Carpatho-Pannonian area hosts some of Europe's largest porphyry epithermal Cu-Au ore systems associated with shallow subvolcanic intrusions. Detailed field observations combined with K-Ar ages, geochemical analyses, Sr-Nd isotopes and paleomagnetic data constrain a model for the geotectonic evolution and processes of melt generation that may account for the exceptional mineralizing potential of the magmatic activity in this region. The magmatic activity developed mainly between 14.7 and 7.4 Ma and after a gap ceased at around 1.6 Ma. Geotectonic conditions do not support contemporaneous subduction processes, but were represented by transtensional and rotational tectonics, which generated horst and graben structures and favoured the generation and ascent of magmas. The "subduction signature" of the magmas emphasizes the significant involvement of fluids (mantle lithosphere and/or lower crust) inherited during previous geodynamic events. The mechanism of magmagenesis is considered to be related to decompressional melting (various degrees of) of a heterogeneous source situated at the crust-lithosphere mantle boundary. Mixing with asthenospheric melts generated during the extension-related attenuation of the lithosphere may also be implied. The evolution from normal to adakiticlike calc-alkaline and alkaline magmas generally is time-dependent as a consequence of variable fluid-present melting. Fractional crystallization-assimilation processes in shallow magma chambers are suggested for early magmatism but were almost absent from later magmatism, which related to an increasingly extensional regime. The youngest alkalic (shoshonitic) magmatism (1.6 Ma) is asthenosphere-derived, but in a different extensional event, being almost coeval with the OIB-like alkali-basaltic magmatism (2.5 Ma) occurring along the South Transylvanian fault. The fluid-present melting of the source seems to be the critical factor for the presence of the copper-gold-bearing mineralizing fluids.

Keywords: Romania, Apuseni Mountains, Miocene, calc-alkaline, alkaline, adakite-like, extension.

Introduction

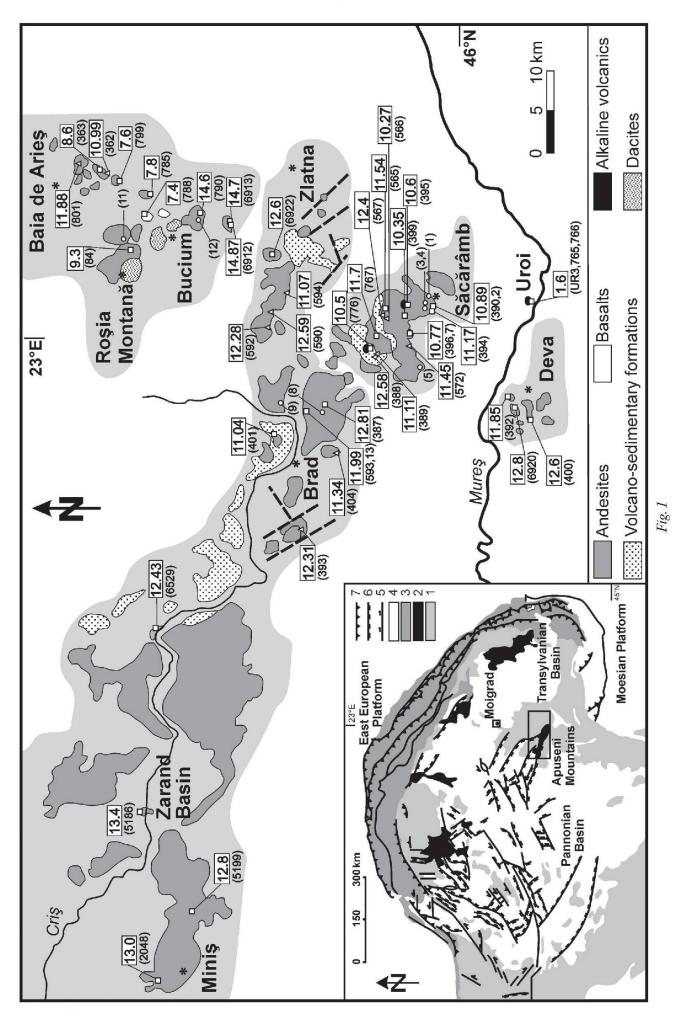
Neogene calc-alkaline and alkaline magmatic rocks in the Apuseni Mountains (Romania) crop out either in intra-mountain basins such as the ca. 100 km long Zarand-Brad-Zlatna Basin, or in a cluster of magmatic bodies that are orientated roughly NW-SE (Fig. 1). The isolated position of these magmatic products with respect to the Carpathian fold-and-thrust belt, some 200-km behind the East Carpathian main volcanic arc, is striking. Although a "subduction signature" has been already demonstrated for the volcanic rocks (e.g. Borcoș et al., 1972; Roșu et al., 1996), geotectonic models, which invoke subduction-related processes (e.g. Rădulescu and Săndulescu; 1973; Bocaletti et al., 1973; Bleahu, 1974) have so far failed to explain the unusual position of this volcanism. In contrast, some authors (Roşu et al., 1996; Balintoni and Vlad, 1998; Seghedi et al., 1998) have suggested that these Neogene calc-alkaline to alkaline magmas were generated in response to extension of the lithosphere.

Neogene magmatism is accompanied by significant metallogenetic activity, particularly for Cu–Au (Mo), together with Au–Ag \pm Te and base metal mineralization (Udubaşa et al., 2001). However, not all the intrusions are accompanied by

 ¹ Geological Institute of Romania, str. Caransebeş, 1, 78344 Bucharest 32, Romania. <rosu@igr.ro>
 ² Institute of Geodynamics, 19-21, str. J.-L. Calderon, 70201 Bucharest, Romania.
 ³ Research School of Earth Sciences at UCL/Birkbeck, University of London, Malet St., London WC1E 7HX, UK.

 ⁴ Department of Geology, Royal Holloway, London University, Egham, Surrey TW20 OEX, UK.
 ⁵ Institute of Nuclear Research of the Hungarian Academy of Sciences, P.O. Box 51, Bem ter 18/c, H-4001 Debrecen, Hungary.

⁶ University of Bucharest, Paleomagnetism Laboratory, Bălcescu 1, 70111 Bucharest, Romania.



mineralization. A variety of mineral deposit types are present including porphyry copper, low-sulfidation and rarer high-sulfidation epithermal veins, breccia pipes and replacement bodies.

The purpose of this paper is to describe and interpret the nature and origin of calc-alkaline and alkaline Neogene magmas in the Apuseni Mountains. The presence of adakite-like characteristics as pointed out by Roşu et al (2001) requires reconciling the "subduction signature" of the magmatic rocks with their unusual tectonic setting. This contribution provides a new insight into the generation of calc-alkaline magmatism in a tectonic setting, which was not subjected to subduction, on the basis of a review of existing and new geochemical and isotopic data.

Geologic and tectonic setting

In recent geotectonic models of the Carpathian-Pannonian region (e.g. Csontos, 1995), the Apuseni Mountains are part of the Tisia (Tisza-Dacia) lithospheric block, whose eastward translation, along with the Alcapa block, constituted the active driving force of the Carpathian collision and consequent orogenesis during Cretaceous to Miocene times (Royden, 1988; Săndulescu, 1988; Royden and Burchfiel, 1989; Csontos et al., 1992; Csontos, 1995). Paleomagnetic data demonstrate that during Eocene-Early Miocene times, the Tisia block experienced a 20° clockwise rotation at the same time as the Alcapa block underwent counterclockwise rotation. The Apuseni Mountains underwent a further 60° clockwise rotation after cessation of the counterclockwise rotation of the Alcapa block. This rotation started around 14 Ma, diminished at 13 Ma to around 28° and ceased at around 12 Ma (Panaiotu, 1998, 1999).

The northern Apuseni Mountains have a basement of metamorphic rocks and associated anatectic Hercynian granites, belonging to the Inner Dacides (Ianovici et al., 1969, 1976; Săndulescu, 1984; Balintoni, 1994, 1997), with a Permian posttectonic sedimentary and volcanic cover (Stan, 1987). The southern Apuseni Mountains are dominated by the Tethyan ophiolitic suture zone (Săndulescu, 1984), including Lower-Jurassic pillow lava and sheeted dykes (Savu, 1996; Nicolae, 1995) and Jurassic calc-alkaline volcanics (Nicolae, 1995), as well as Lower to Upper Jurassic ocean-floor and continental shelf sediments, and Lower Cretaceous flysch and wildflysch (Lupu, 1976). Calc-alkaline intrusive rocks pierced the ophiolitic basement during Late Jurassic–Early Cretaceous times (Ștefan, 1986; Nicolae, 1995).

During the Late Cretaceous–Paleogene times, "banatitic" magmatism developed along a N-S alignment crossing through both the Apuseni Mountains and the western part of the South Carpathians and Dinarides (Ștefan et al., 1992; Berza et al., 1998), and was partly coeval with Maastrichtian-Paleocene molasse deposition. Post-Paleocene tectonic uplift of the whole area interrupted sedimentation until it resumed in Early-Middle Miocene times. The post-suture (i.e. post-Laramian) evolution of the Apuseni Mountains is related to brittle tectonics (Royden, 1988; Săndulescu, 1988) during the Paleogene-Neogene interval as a consequence of its behaviour as a single rigid block (Tisia block). This tectonic style, mainly marked by horst and graben structures, which are visible mostly along the northern and western edges of the Apuseni Mountains (Fig. 1), is a consequence of the Neogene extensional development of the neighbouring Transylvanian and Pannonian Basins (Fodor et al., 1999), as well as of the translational and rotational movements of the Tisia block (Pătrașcu et al., 1994; Csontos, 1995; Panaiotu, 1998; Seghedi et al., 1998; Roşu et al., 2000). From Badenian times the Apuseni Mountains formed the high-relief part of the Tisia block, left upstanding after the general subsidence of the Pannonian and early Transylvanian basins. Development of the Neogene volcanism was closely related to this extensional evolutionary stage of the Apuseni Mountains, as part of the Tisia block.

Spatial distribution of Neogene volcanic rocks

The overall spatial distribution of Neogene magmatic rocks in the southern Apuseni Mountains (Fig. 1) strongly suggests a NW–SE oriented development of the igneous activity and a connection with coeval Miocene sedimentation in exten-

Fig. 1 Sketch map of Neogene volcanic rocks in the Apuseni Mountains and location of analyzed samples: open squares—K–Ar ages and geochemical data; open triangles—K–Ar ages only; open circles—geochemical data only. All ages are in Ma (boxed), samples numbers in brackets refer to Table 1. Light grey background shading: grouping of volcanic centres as in Fig. 2. Inset: geological sketch of Carpathian-Pannonian realm showing Apuseni Mountains and Moigrad occurrence (boxed). Regional map with schematic deformation structures during Middle Miocene after Matenco (1997). Symbols: 1a —internal basement; 1b—ophiolite belt; 2—Neogene magmatic rocks; 3—thin-skinned belt; 4—autochthonous foreland and intra/inter-mountain depressions; 5—dextral/sinistral fault; 6—normal fault; 7—thrust fault.

sion-controlled small basins (Roşu et al., 1997; Ciulavu, 1999). However, closer examination of the spatial occurrence of the outcrops reveals a more complicated pattern (Fig. 1). Most magmatic rocks are distributed along a WNW–ESE trend, especially between Miniş in the west and Zlatna in the east, within a ca. 100 km long area. Many of the igneous rocks are concentrated in the eastern half of the area and apparently follow a NNE–SSW trend, ca. 60 km long, between Baia de Arieş in the north and Deva in the south (Fig. 1). These two "alignments" (we use the term "alignment" without any genetic or tectonic connotation) cross each other at the south-eastern end of the WNW–ESE "alignment".

Along the NNE–SSW "alignment" magmatic rocks occur in several volcano-intrusive structures (Roşu et al., 1997). From north to south they are: (1) Baia de Arieş, Roşia Montană-Bucium; (2) Zarand, Brad, Zlatna; (3) Săcărâmb and (4) Deva, where we include also the youngest activity at Uroi (Fig. 2). There is an additional, isolated, small-scale occurrence at the northernmost edge of the Apuseni Mountains at Moigrad, located about halfway between the Southern Apuseni and the Oaş-Gutâi Neogene volcanic areas (Fig. 1) (Ștefan et al., 1986).

Petrography

The Neogene magmatic rocks in the Apuseni Mountains range from basaltic-andesites to dacites, with subordinate occurrences of alkaline affinity. However, andesite is the most common and volumetrically the prevalent rock-type (Fig. 1). Basaltic andesites are present as two small-scale occurrences in the Detunata hills, but also occur in the Zarand area. These rocks are slightly porphyritic, with plagioclase, augite, olivine and resorbed amphibole microphenocrysts in a groundmass of plagioclase microlites and augite, magnetite, ilmenite, olivine, resorbed amphibole and glass (Savu et al., 1993).

Andesites display a large spectrum of varieties. Two-pyroxene andesites are abundant in the Zarand Mountains. They contain abundant clinoand orthopyroxene phenocrysts, generally showing corroded and opaque rims. Amphibole \pm pyroxene andesites are present mostly in the eastern half of the region. They are largely porphyritic and have plagioclase, amphibole, clino-orthopyroxene, and sometimes, corroded quartz and accessory Fe–Ti oxides, apatite, zircon, sulphides and Cr-spinels. Rare garnet-bearing varieties can be found at Zlatna, Bucium and in the Brad areas.

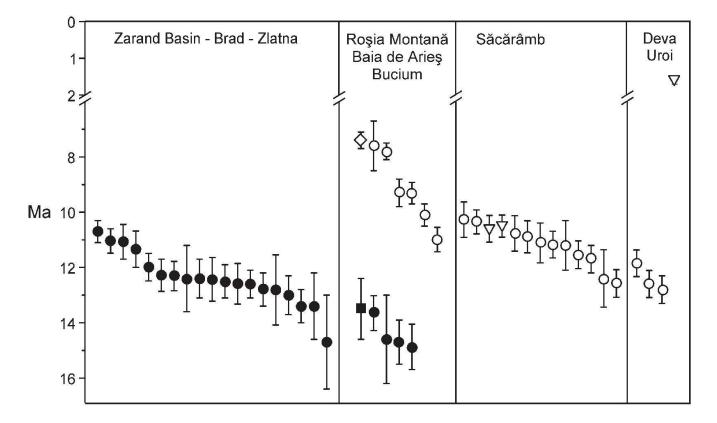


Fig. 2 Time evolution of volcanic activity in the Southern Apuseni Mountains. Symbols for rock types (black symbols are normal calc-alkaline rocks, open symbols are adakite-like calc-alkaline rocks): squares—dacites; circles—andesites; diamond—basalts andesites; triangle—alkaline rocks. (see Fig. 1 for area locations). K–Ar ages from Pécskay at al. (1995), Roşu et al. (1997) and this study.

Amphibole-biotite \pm pyroxene and esites occur in the Săcărâmb, Deva and Baia de Arieș areas. The main phenocrysts are plagioclase, amphibole, biotite, two pyroxenes and the same accessory minerals as for the amphibole \pm pyroxene and esites. These rock types also often contain quartz phenocrysts. The spatial distribution of different types of andesites seems to follow a systematic trend, with the more basic pyroxene-bearing varieties in the west, and more acidic, amphibole and biotitebearing varieties in the east and towards the extremities of the NNE-SSW "alignment". Intermediate-type, amphibole-pyroxene andesites occur in between. Andesites and porphyritic microdiorites also occur as a cluster of small intrusive bodies at Moigrad. Their phenocryst assemblage includes plagioclase, clinopyroxene and sporadic orthopyroxene and amphibole, and sometimes biotite (Ștefan et al., 1986).

Altered dacites are present as clasts in ~15 Ma intra-basinal volcaniclastic and sedimentary deposits (Cioflica et al., 1966; Roşu et al., 1997). They display a phenocryst assemblage of plagioclase, quartz, biotite and minor amphibole. Dacite intrusions are mostly found in the Roşia Montană area, showing porphyritic textures with plagioclase, quartz, amphibole and biotite as phenocrysts, and magnetite, ilmenite, apatite and zircon as accessory minerals in a microgranular groundmass.

Besides the above-mentioned lithologies, which are characterized by normal calc-alkaline compositions, there are a few small-scale occurrences of alkaline rocks in the south-eastern part of the region. Two of them occur in the Săcărâmb area (trachyandesite and microdiorite plotted in the basaltic trachyandesite field in Fig. 3) and the third, a trachyandesite body, at Uroi in the southeastern extremity of the region (Fig. 3). Trachyandesite from Zâmbrița is slightly porphyritic, dark, and contains plagioclase, amphibole, two pyroxenes, biotite and quartz as microphenocrysts in a microgranular groundmass of the same composition, as well as apatite, zircon, magnetite, ilmenite and Cr-spinels as accessories. The microdiorites from Pârâul lui Toader contain several generations of plagioclase, amphibole substituted either by clinopyroxene or an aggregate of clinopyroxene, plagioclase, quartz and biotite, fresh amphibole, clinopyroxene along apatite, zircon, magnetite, ilmenite and sulphides as accessories. The Uroi trachyandesites (according to a TAS diagram) or shoshonites (according to a K_2O vs. SiO₂ diagram) closely resemble the shoshonites, which occur at the southeastern end of the East Carpathian volcanic range (Seghedi et al., 1986, 1987; Mason et al., 1996). They display a disequilibrium mineral assemblage containing Tiaugite, hypersthene, amphibole and biotite

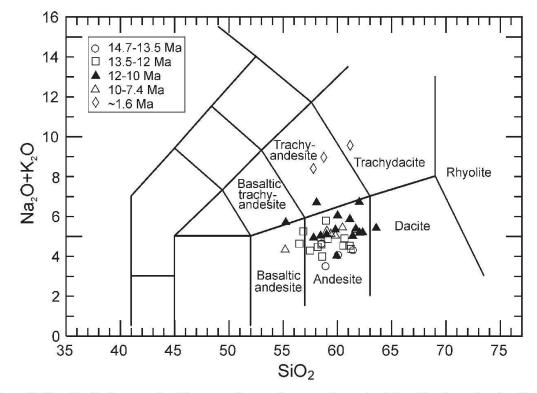


Fig. 3 SiO₂ vs. $K_2O + Na_2O$ diagram for Neogene Apuseni magmatic rocks (classification after Le Bas et al., 1986). Legend: Rocks in the age interval: 14.7-13.5 Ma – open circles; 13.5-12 Ma – open squares; 12-10 Ma – filled triangles; 10-7.4 Ma – open triangles; ~1.6 Ma – open diamonds.

Sample		linates	Locality	Lithology	K (Q()	$^{40}Ar_{rad}$	$^{40}\text{Ar}_{rad}$	K-Ar ages	Source
	N	Е	Roșia Monta	nă - Bucium -	(%) Baia de	(%) Aries	(ccSTP/g)		
6913	46 20979	23 17700	Bucium S	mδ am px	1.14	100 000 000 00 00 3 0	6.618x10 ⁻⁷	14 7+0 8	2, 5
6912			Bucium S	mδ am px	0.94			14.87 ± 0.82	4
790		23.21397		α am px	1.21		6.916x10 ⁻⁷		1,5
801			Valea Lacului	α am bi	1.83			11.88 ± 0.59	4
362		23.28672		α q am bi	1.25			10.99 ± 0.44	4
363		23.28811		α q am bi	1.17		4.245×10^{-7}		4,5
84		23.14720		α q am px	1.41		5.095×10^{-7}		1, 5
785			Geamăna W	α am px	1.27		3.883x10 ⁻⁷		2, 5
799		23.24746		$\alpha \text{ am} px$ $\alpha \text{ am} px$	1.20		3.533x10 ⁻⁷		2, 5
788		23.19917	· · ·	αβ	1.20		3.602×10^{-7}		1, 5
11			Varsii Mari	α am px	1.50	57.5	5.002A10	7.4±0.5	5
12			Bucium Tarnita	α am px					5
12	40.23293	25.10055		Basin – Brad	- 7latna				5
117	46 22681	22.47834		α am px	1.27		6.623x10 ⁻⁷	13.4+0.6	1, 5
5186		22.35007		α am px	1.01		5.293×10^{-7}		1, 5
2048		21.96474			1.22		6.195×10^{-7}		1, 5
387		22.87728		α px α q am bi±px	1.05			13.0 ± 0.7 12.81±1.27	4, 5
5199			Chişindia	STATE STATE	1.18		5.897x10 ⁻⁷		1, 5
6922			Trâmpoiele	α px ms am ny	1.18		3.697×10^{-7} 8.621x10 ⁻⁷		$\frac{1}{2}, 5$
590				mδ am px				12.0 ± 0.3 12.59 ± 0.73	2, 3 4
			Ciungi- Stanija	α am px	1.56			12.39 ± 0.73 12.43 ± 0.79	
6529		22.52739		αpx	0.94			12.43 ± 0.79 12.31 ± 0.53	4, 5
393			Caracel - Tebea	αpx	1.11				4
592			Ciungi- Stanija	α am px	1.31	37.9	6.275x10	12.28±0.58	4
593			Valea Arsului	α am px	1.27	51.8	5.491x10	$11.99{\pm}\ 0.50$	4
13			Valea Arsului	α am px	1 7 -			11 04 0 77	5
404			Plesa-Brad	αq am bi	1.65			11.34 ± 0.66	4
594			Almasu Mare	α am px	1.61			11.07 ± 0.63	4
401			Brad -v. Steau	α q am bi±px	1.35	62.7	5.813x10	11.04 ± 0.44	4, 5
8			Valea Arsului	α am px					5
9	46.13367	22.90482	Valea Rovina	α am px					5
	45 000 70	22.04097	Maria Oradai	Săcărâmb					2
5			Magura Certej	α am px	0.00	(D 4	0.012 10-7	10 50 0 50	3
388			Valea Draica	α am bi±px	2.02			12.58 ± 0.50	4
567			Dealul Paua-N	α q am bi \pm px				12.40± 1.04	4
767		22.97372		α q am bi±px			4.793x10 ⁻⁷		2,5
565		22.99025		αam	1.49		6.707×10^{-7}		4, 5
572			Dealul Padina	α q am bi \pm px				11.45 ± 0.62	4
394			Goruniste Sac.	α q am bi \pm px				11.17± 0.48	4, 5
389			Valea Draica	α q am bi±px				11.11 ± 0.72	4
390			Zuckerhut	α q am bi±px		31.0	6.327x10	$10.89{\pm}\ 0.58$	4
2			Zuckerhut	α q am bi±px					3
1		23.03473		α q am bi \pm px					3 3 3 3
3		23.02225		α q am bi±px					3
4		23.03633		α q am bi±px			7 4 4 2 7	10.55	
396			Hondol-Baiaga	αam	1.31	26.1	5.449x10 ⁻⁷	10.77 ± 0.64	4, 5
7			Hondol-Baiaga	αam		12.1	- 112 7	10 / 2	5
395			Pârâul lui Toader	-			7.113x10 ⁻⁷		4, 5
776		22.95348		tα	2.46		1.011x10 ⁻⁷		1, 5
399			Macris-Hondol	α q am bi±px				10.35±0.43	4, 5
566	46.02696	22.99028	Dealul Paua S	α q am bi±px	1.72	24.6	6.887x10 ⁻⁷	10.27±0.64	4
(000	45 00/50	22.07770	<u>a 1 1'</u>	Deva		F C 0	E (= 1 + 1 - 7	12.01.0.7	~ -
6920		22.87769		α am	1.14		5.671x10 ⁻⁷		2,5
400		22.85582		α am bi	1.40		6.482×10^{-7}		4,5
392	45.88859	22.90082	Cetate	α am bi	2.09	58.6	9.645x10 ⁻⁷	$11.85{\pm}~0.48$	4, 5
	The state of the second second	1222002 85 12220000 000000	2010 P	Uroi					.
765		23.04474		tα					5
766		23.04474		ta			-		5
UR3	45.85776	23.04474		ta	3.38		2.099x10 ⁻⁷	1.6±0.1	1,5
				orthern Apuse					2 (21)
2479	47.60156	23.54186	Moigrad	α am px±bi	0.93	13.3	4.484x10 ⁻⁷	12.4 ± 1.3	4, 5

Table 1 Sample location, rock type, lithology and K–Ar ages (whole rocks) for Neogene magmatic rocks in Apuseni Mountains. Abbreviation: α -andesite, $\alpha\beta$ -basaltic andesite, $\tau\alpha$ -trachyandesite, $m\delta$ -microdiorite, ν -dacite: am- amphibole, bi-biotite, px-pyroxene, q-quartz. Sources of K–Ar ages are from: (1) Pécskay at al., 1995; (2) Roşu et al., 1997; (4) this study. Geochemical data are from: (3) Alderton et al., 1998 and Alderton and Fallick, 2000; (5) this study.

phenocrysts and accidental quartz xenocrysts, many with reaction rims (Savu et al., 1994).

Sampling and analytical techniques

We used 40 samples for the geochemical and isotopic study (Table 2), some of which are already published in Roşu et al. (2001), Alderton et al. (1998) and Alderton and Fallick (2000). Most of the samples have been dated by the K–Ar method (Roşu et al., 1997; Pécskay et al., 1995a); results for some are presented for the first time here (Table 1). Sample selection took account of freshness (limited amount of hydrothermal alteration) spatial coverage, and lithological representation of Neogene magmatism in the Apuseni Mountains, plus Moigrad at its northern periphery. Thus, the data set can be considered as being representative for the Miocene igneous activity in the Apuseni Mountains.

For K-Ar age determination approximately 500 mg was used for Ar analysis. An Ar extraction line and a mass spectrometer were used for the Ar measurement. Approximately, 100 mg of the pulverized material was digested in HF with the addition of some sulphuric and perchloric acids for the K measurements. 100 ppm of Na and Li were added as buffer and internal standard. K concentration was measured with a digitalized flame photometer of OE-85 type manufactured in Hungary. The inter-laboratory standards HD-B1, GL-O, LP-6 and Asia 1/65 were used for calibration. Details of the instruments, the applied methods and results of calibration have been described elsewhere (Balogh, 1985). The results of the K-Ar age determination are summarized in Table 1. Analytical ages were calculated according to the constants of Steiger and Jäger (1977). All analytical errors represent one standard deviation (i.e. 68% analytical confidence level).

Major and trace element data (Table 2) were obtained on a Philips PW1480 X-ray fluorescence (XRF) spectrometer at the University of London XRF facility at Royal Holloway. Major element oxides were determined on fused glass discs and trace elements on pressed powder pellets, with matrix correction calculated from major element compositions. Analytical reproducibility for most trace elements is ± 1 ppm (2SD), but is about ± 0.3 ppm for Nb, Y and Rb. The REE elements La, Ce and Nd have also been analyzed using this technique for all the samples.

REE concentrations (Table 3) were determined for selected samples by Inductively Coupled Plasma Atomic Emission Spectrometry (ICP-AES) at Royal Holloway, using the method described by Walsh et al. (1981). Powdered samples (0.5 g) were dissolved in HF and HClO₄. The residue was ignited and fused with NaOH, and the solution was passed through ion exchange columns, which separated and concentrated the REE before analysis. In-house standards were also analyzed to check the accuracy of the method.

Sr–Nd isotope ratios were determined using the VG-354 5-collector mass spectrometer at the University of London radiogenic isotope facility, with Nd analyzed as oxide (Thirlwall, 1991). Measured Sr and Nd isotope standard ratios for ⁸⁷Sr/⁸⁶Sr on SRM987 and ¹⁴³Nd/¹⁴⁴Nd on an inhouse "Aldrich" standard were 0.710248 and 0.511420 (equivalent to La Jolla of 0.511857; Thirlwall, 1991). Results are shown in Table 2. No age corrections were made since they are not significant for ⁸⁷Sr/⁸⁶Sr at ~10 Ma.

Age and time-space evolution

Neogene magmatic rocks in the Apuseni Mountains range in age from 14.7 to 7.4 Ma, except for one occurrence (Uroi), which is 1.6 Ma old (Pécskay et al., 1995a; Roşu et al., 1997, 1998, 2000). The general time-space evolution of volcanism is presented in Figs. 1 and 2. Compared with other Neogene volcanic areas of the Carpathians, the magmatic rocks in the Apuseni Mountains are roughly coeval with those from the Tokaj-Slanske area and Vihorlat-Beregovo-Oaş-Gutâi-Ţibleş arc segment (Pécskay et al., 1995b, 2000; Roşu et al., 1997).

The earliest volcanic rocks are Lower Badenian (ca. 15 Ma old) dacitic tuffs, the age of which is inferred from stratigraphic relationships with paleontologically dated Miocene sediments (Roşu et al., 1997). Intermediate calc-alkaline magmatic activity has produced complex volcano-intrusive structures. Except for lava flows and associated volcaniclastic deposits in the Zarand Mountains, most of the porphyritic andesites occur as small intrusive bodies (Roşu et al., 1997).

		(100 A 100 A 100 A	TA VIVA-WORAANA AND VION VION	0.000000000000000000000000000000000000	With Reprosedual Resource		A NUMBER OF A DOMESTIC OF A DO						1990	CAKAND-BK	NTT TI		TTTT			ľ
	788	12	785	84	11	6913	799	790	363	6529	6	5186		8	13		6922	117	387	401
	55.20	58.91	59.04	59.4	59.83	60.00	60.47	51.43	61.7	57.48	58.61	58.52		59.10	59.94		60.67	61.13	61.27	63.58
	0.9	0.62	0.73	0.6	0.5	0.8	0.7	0.64	0.67	0.8	0.57	0.74		0.61	0.69		0.63	0.64	0.62	0.53
	16.00	17.94	18.67	18.65	17.64	18.86	18.25	18.63	16.55	17.64	17.5	17.97		17.39	18.49		17.72	17.59	17.59	17.93
	6.83	6.81	5.59	5.59	4.84	6.78	5.20	6.05	5.62	7.92	6.92	7.12		7.48	6.86		7.19	6.36	6.18	4.53
	0.15	0.15	0.12	0.14	0.15	0.1°	0.1^{2}	0.13	0.14	0.16	0.14	0.13		0.06	0.1		0.18	0.14	0.14	0.24
	6.36	3.08	3.55	2.69	2.04	2.10	2.95	2.45	2.93	3.63	3.55	3.18		3.23	1.83		2.54	2.8	2.62	1.50
	9.71	7.74	7.19	7.31	6.62	7.4	6.33	7.06	5.87	7.8	7.21	7.29		5.72	5.89		6.73	6.73	7.43	5.43
	2.84	2.73	3.72	3.22	3.28	2.9	3.71	2.88	3.29	3.13	2.68	3.38		3.71	2.8		3.38	3.04	3.05	3.49
	1.45	0.74	1.51	1.86	1.72	1.1	1.69	1.39	1.99	1.12	1.27	1.18		1.13	1.18		1.49	1.46	1.28	1.89
	0.26	0.12	0.36	0.25	0.26	0.10	0.25	0.14	0.28	0.23	0.14	0.19		0.17	0.22		0.14	0.19	0.21	0.18
	1.44	01.66	00.40	11.44	01.66	۲.UU]	50.66	0.00	40.64	16.66	C7.UU1	1.44		+C.UUL	70.001		10.00T	100.00	60.UUI	C.44
LOI Ma#	0.26	0.94	0.31	0.09	2.89	1.1	0.71	0.95	0.36	0.21	1.64	0.27	0.44	1.96	2.04	0.44	1.25	1.89	1.99	1.04
	640.0	C1+:0	000	0 + .0		C:n	70.0	H	00000	0/+.0		1.5		10+-0			0.412	004.0	0/1-0	160.0
	26.1	Ľ	18.5	5.8	S	8.4	8.7	3.9	7.3	10.7		10.9		9	×		6.2	8	7.2	5.8
	24	6	55	12.4	Ś	22.4	13.2	15.9	25.3	30.8		21.9		ŝ	11		9.8	18.4	16.3	12.8
	02	169	54	69.5	22	96.2	187	1 0	50	203		149		167	128		146	139	163	90
	38.4	25	19.1	23	16	14.8	27.5	20.2	20.4	26.5		17.7		22	24		18.4	19.9	23.2	15.6
	61.3	332	49.3	39.1	8	8.3	27.6	11.5	31.8	40.4		38.8		066	34		70.8	33.1	39.3	14.1
	59.1	88	59.3	58.5	64	91.4	63.8	59.8	64.3	68.6		71.1		78	70		54.8	67.1	71.9	67.9
	23.4	18	19.3	18.2	19	20.7	18.3	[7.4	17.8	17.2		18		17	19		17.2	16.6	17.4	17.5
	11.6	ŝ	15.2	15.1	12	6.9	19	T.T	19.7	5.3		3.9		L	10		34.3	L	7.3	10.8
	96	207 1.	.12	78	559	225	733	12	565	354		274		362	351		391	312	385	321
	40.6	16	31.4	66.4	59	36.4	43.3	50.1	60	33.6		34.2		31	24		45.6	40.5	37	62.6
	68	212	83	02	139	225	245	22	211	238		230		183	415		386	278	303	155
	80	LL	46	89	110	[49	118	1	56	110		127		88	66		88.9	108	96.2	00
	16.8	9	17.4	7.2	8	8.5	18.6	7.8	17.4	5.1		5.8		5	Ľ		L	6.2	7.2	8.1
	4.6	4	7.9	5.1	9	4.1	10.9	4.6	8.8	3.9		4.6		ω	4		S	4.5	4.3	5.3
	19.1	21	17.9	20.3	19	32.1	20.8	22.8	21.2	24.1		25.3		24	21		20.3	22.2	20.1	29.3
	20.5	11	33	19.7	21	15.2	35.3	16.3	29.7	12.6		11.9		11	19		12	13.7	14	24.9
	40	24	59.6	32.3	39	35.5	64.5	34.4	57	27.6		29.9		25	32		27.2	28	29.9	38.6
	19.2	12	25.9	16.2	18	20.3	26.2	16.8	25	15.4		15.5		13	19		13	14.6	14.4	22.5
3	0.7044	0	0	0	0	0	0	08312	.704704	0		0		0	0		0.706252	0	0	705608
U	0.512689	0 (0	0	0	0	0	12421).512667	0		0		0	0		0.512426	0	0	.512593
	7.4	14.2 ^a	7.8	9.3	9.4ª	14.7	7.6	[4.6	9.31	12.43		13.4		12.6 ^a	11.9 ^a		12.6	13.4	12.81	11.04

UR-3	61 10	01.10	15.64	4.04	0.07	2.96	4.79	4.21	5.32	0.61	69.66	0.23 0.592	41	38.5	84.3	L	20.4	61.3	23.4	37.1	353	58.6	378	\$17	24.9	20.1	16.5	.06	.84	63	.704441	.51268	1.6
766	50 75											0.27 0.604																		57.8		0 0	1.6
765	01 13	80.0	15.57	5.5	0.11	3.87	6.44	4.44	3.93	0.71	99.34	0.57 0.582																		66.7		0	1.6
2 2479	56 51	10.00	18.3	7.62	0.12	3.18	7.56	3.44	1.15	0.29	99.04	0.8 0.453	4.9	11.8	46	19.2	8.9	35.5	18.9	2.5	57	34.6	81	30	6.9	3.2	24	20.1	42	20.7	70571		12.4
392	60.02	00.00	17.59	4.2	0.11	2.02	6.51	3.75	2.26	0.17	97.08	3 2.13 98 0.488	3	10	150	12	14	40	19.5	33	800	40	300	110	16	20	18	63	120	61	0	0	11.85
400 400	005	20. 20.	19.1	5.5	0.1	2.7	6.7	3.8	1.8	0.2	L.66	0.4	4.2	11.9	90	19	30.2	47.2	17.8	30	42	37.3	168	70.1	7.9	11.7	17.8	48.8	84.2	30.2	70398	0.512678	12.6
6920	26.07	10.00	18.3	5.69	0.11	2.94	8.08	3.89	1.32	0.22	98	1.39	3	10	360	34	90	53	16	14	2190 1	35	2600 1	124	12	10.8	15	47	80	42	0	0	12.8
394	60 23	0.53	16.97	5.2	0.13	3.32	5.95	3.27	1.88	0.2	99.78	1.62 0.558	14.3	83.5	133	20	29.1	55.8	17	17	635	54.6	1274 2	95.5	10.3	7.5	19.6	25.5	45.8	19.9	0.704744	0.512656	11.17
565											18 - 51	0.93	6.4		138																0	0	11.54
399												1.07 0.589		54.8	111	14	19.9	59.6	19.4	36.1	1737	55.2	1763	162	15	19.7	18.6	76.3	141	55	0 q9(0	10.35
2°												0.84 3 0.482		24	141	17	46	63	17	21	802	52	1441	104	11	6	17	27	51	21	2 0.7046(4 0 0	10.89
767	61 11	0.56 0.56	17.49	5.23	0.12	3.69	7.05	3.51	1.47	0.18	100.71	0.8 3 0.583	22	83.4	131	17.7	33.4	60.6	17.8	21.9	1005	39.5	945	101	6	5.7	19.6	25	43	20.1	ь 0.70450	0.512634	11.7
4°	61 15	.								0.25		1.23 2 0.48	6	28	152	19	46	63	17	19	756	79	1506	104	11	6	19	28	51	21	b 0.70467	0	11 ^a
° 3°	50.01	10.6C	17.02	5.72	0.11	2.8	6.35	3.29	1.76	0.21	98.03	1.18 6 0.492	10	19	169	22	57	62	17	18	<i>1</i> 99	47	1356	96	10	8	20	28	53	22	0.704526	0	11 ^a
5°												2.85 5 0.476		9	141	18	5	99	18	14	533	40	506	104	8	S	21	16	33	16	.705316 ^b	0 0 0 0	14.0^{a}
1°	20 16	04.00	17.18	5.99	0.16	2.43	7.27	3.13	1.86	0.35	99.63	2.1 3 0.445		23	147	21	33	78	18	22	606	45	1143	146	11	10	29	37	71	29			
776	20.00	60.0C	15.79	5.82	0.1	4.85	6.93	3.74	2.92	0.34	99.29	0.57 6 0.623		89.9	149	18.8	25.3	65.8	19.7	51.1	2770	53.7	2165	171	16.3	21.6	22.2	92.7	169.8	67.2	0.70425	0.51260	10.5
396	50.05	19.60 0.61	19.39	5.62	0.11	2.19	7.29	3.63	1.66	0.17	100.49	0 0.436	7.2	19.8	142	21.7	15.1	63.5	17.9	9.7	568	54.6	491	103	7.5	2.6	21.2	15.1	30.1	15.2	3b 0	0	a 10.77
7	57 01	10.10	18.46	5.74	0.12	1.56	7.81	3.42	1.47	0.17	99.81	3 2.66 3 0.350	8	Ţ	142	20	24	70	18	10	615	41	525	100	L	ε	20	15	30	15	0.70514	0	10.77^{a}
395	20.22	0.84	17.6	7.84	0.14	3.7	8.71	3.65	2.01	0.2	99.94	$1.23 \\ 0.483$	7.2	11.1	290	33.2	158	55.7	18.9	61.9	2044	40.5	2038	79.4	7.3	6.6	21	42.7	85.3	37.9	0	0 P	10.6
	0:0	U LiO	ALO,	Fe,O ₃	MnO	MgO	CaO	Na,O	K,Õ	P_2O_5	Total	LOI Mg#	Ï	Cr	>	Sc	Cu	Zn	Ga	\mathbf{Pb}	Sr	Rb	Ba	Z_{T}	$^{\rm Q}$	Th	Υ	La	Ce	Nd	87/86Sr	143/144N,	Age

Table 2 (continued).

Table 3 REE for selected samples.

Sample	790	5199	6922	400	2479	767	401	394	776	363	788	UR-3
La	15.70	11.50	13.90	46.50	20.70	23.40	23.30	25.20	91.70	30.60	20.4	111.30
Ce	35.10	27.80	30.60	85.20	45.50	45.80	41.10	47.37	178.8	62.59	43.00	205.70
Pr	4.10	3.56	3.57	9.17	5.27	5.46	6.02	5.58	20.44	7.34	5.06	21.50
Nd	15.80	14.60	13.80	27.50	20.70	19.10	21.70	15.40	66.40	21.00	19.40	67.3
Sm	3.28	3.38	2.94	4.20	3.98	3.29	4.16	3.33	9.43	4.62	3.76	8.76
Eu	0.97	0.94	0.87	1.21	1.28	1.05	1.25	1.02	2.51	1.27	1.22	2.32
Gd	3.48	4.13	3.23	3.30	4.00	3.40	4.66	3.05	6.50	3.95	3.79	5.53
Dy	3.68	4.59	3.32	2.65	3.85	2.99	4.41	2.80	4.02	3.42	3.40	3.26
Ho	0.73	0.93	0.65	0.55	0.76	0.59	0.88	0.56	0.75	0.67	0.66	0.57
Er	2.15	2.87	1.91	1.57	2.18	1.66	2.57	1.78	1.56	2.06	1.88	1.05
Yb	2.13	2.74	1.75	1.57	2.11	1.71	2.48	1.66	1.64	1.90	1.73	1.02
Lu	0.32	0.43	0.26	0.26	0.32	0.27	0.39	0.28	0.25	0.32	0.27	0.15
Eu/Eu*	0.88	0.77	0.87	0.99	0.98	0.97	0.86	0.98	0.98	0.91	1	1.02
(Ce/Yb)N	4.19	2.57	4.41	13.9	5.48	6.78	4.21	7.31	27.56	8.42	6.29	51.72
(Gd/Yb)N	1.31	1.2	1.46	1.69	1.51	1.58	1.5	1.48	3.15	1.67	1.75	4.37
(Yb/Lu)N	1.02	1	1.03	0.92	1.01	0.97	0.98	0.93	1	0.91	0.98	1.05

Basins development in the central part and western half of the region (in the Zarand Mountains) preserved the volcanic deposits in depressions. The oldest rocks (>14 Ma) dated by radiometric methods occur in the Rosia Montană-Bucium and Brad areas (Fig. 2). Volcanic activity then started in the west, in the Zarand basin, where K-Ar ages of 13.4-12.4 Ma have been obtained. From 13 to 11 Ma, volcanic activity shifted towards the east, occurring mostly in the eastern part of the WNW-ESE "alignment" and in the southern half of the NNE–SSW "alignment" (Fig. 1). At 11–9 Ma magmatic activity continued in the eastern part of the WNW-ESE "alignment", but shifted again into the northern half of the NNE-SSW "alignment" where it remained focused for the next 2 Ma (9-7 Ma) (Fig. 1). The only magmatic occurrence younger than 7.4 Ma is at Uroi (1.6 Ma) at the south-eastern most edge of the Apuseni Mountains, after a gap in activity of about 6 Ma. The and esites at Moigrad are 12.4 ± 1.3 Ma old, well within the range of the rest of the Apuseni Mountains volcanic rocks.

Geochemistry

Major elements

Major element compositions of the studied samples are given in Table 2. With few exceptions, most of them plot in the andesite field (Fig. 3). Besides the alkaline rocks of Uroi, which plot in the trachyandesitic and trachydacitic field, there are other three rocks displaying high-K calc-alkaline features. These are "Pârâul lui Toader microdiorite" (765), which plots in the basaltic-trachyandesite field and the Zâmbrița (766) sample in the trachyandesite field, as do the Uroi trachyandesite and trachydacite (UR3). Two of them belong to the 7.4–10 Ma age group of the Săcărâmb area (Figs. 1, 2, Table 2). The Moigrad andesite plots within the medium-K andesite field together with most of the Apuseni Mountains Neogene rocks.

Major element variations are typical for calcalkaline rocks, with MgO, FeO*, CaO and TiO₂ decreasing with increasing SiO_2 . Na₂O and P₂O₅ remain roughly constant as no significant plagioclase and apatite fractionation occurred during magma evolution. When compared with Neogene volcanics in the East Carpathian arc, the Apuseni Mountains samples plot in a similar field to those in the Gutâi Mountains (Kovacs et al., 1998), except for the trachyandesites. Generally, they are very similar to Neogene volcanics of any of the East Carpathian arc segments, such as the Ukrainian Trans-Carpathian region (Seghedi et al., 2001), or the Călimani-Gurghiu-Harghita chain (Seghedi et al., 1995; Mason et al., 1996), but without large major element variations.

Trace elements

Trace element contents are given in Table 2. Ni and Cr contents show a large variation. Ni ranges from 3.9 to 56 ppm, but most of the samples contain <20 ppm. Seven samples have >20 ppm, among them the Detunata basaltic andesite. Cr contents vary from 5 to 90 ppm with the exception of the Detunata basaltic andesite (224 ppm). Seven samples have >50 ppm Cr, among them most are trachyandesites. The relatively high Ni and Cr, along with high Mg# of the high-K rocks is striking, as compared with the rest of the rocks. Mg# displays a wide spectrum, from 0.35 to 0.65, and is slightly higher among the younger rocks (Table 2).

High field strength elements (HFSE) such as Zr and Nb display a particular behaviour. Zr is in the range 70–317 ppm while Nb varies from 8 to 30 ppm. They do not vary significantly with SiO_2 content, but there is a slight increase of Zr with increasing Mg#. The most intriguing feature is, however, that the igneous rocks in the Apuseni Mountains very clearly cluster in three groups according to their Zr and, especially, Nb content (Fig. 4). The rocks can be grouped in "low-Nb" (5– 12 ppm) to "medium-Nb" (15-20 ppm) and "high-Nb" (>23 ppm) rocks. Uroi trachyandesites form the high-Nb group. Detunata basaltic andesites, two of the three high-K rocks and other three samples belong to the medium-Nb group, while all the remaining samples constitute the low-Nb group. Zr content follows Nb as well, so that high-Nb rocks are also high-Zr rocks, although Zr-clustering is not as obvious as Nb-clustering. Data suggest that HFSE distribution is source-controlled and not related to differentiation processes.

Large ion lithophile elements (LILE), especially Sr (212–2770 ppm) and Ba (181–2165 ppm), display a wide range of concentrations. They show no correlation with SiO₂ or Mg#, but correlate positively with each other (Fig. 5). Although the range in Sr and Ba concentrations is large, over one order of magnitude, there are no obvious gaps for high-Sr and/or high-Ba groups, as is the case of the Nb groups. However, generally, low-Sr rocks are older ones and high-Sr rocks are the younger ones (Roşu et al., 2000). High-Sr and high-Ba rocks are characteristic of the Apuseni Mountains, but they are uncommon in the East Carpathian arc (Kovacs, 1998; Seghedi et al., 2001), except for its southernmost segment where similar rocks are present (Seghedi et al., 1986, 1987; Mason et al., 1996). Bostinescu and Savu (1996) highlighted the andesites from the Deva area as being high-Sr and high-Ba, in contrast to the other Neogene volcanics in the Apuseni Mountains, but our data show that high-Sr and high-Ba rocks are not restricted to the Deva area. In addition to the Neogene magmatic rocks, Savu (2001, 2002) pointed out that Paleogene magmatic rocks in the Mureş Valley are also enriched in Sr and Ba, suggesting that the magmatic rocks have "adakitic features", controlled by tectonic processes.

An important characteristic of the Apuseni Mountains samples is their high Sr/Y ratio (Fig. 6). This specific geochemical characteristic links part of the Apuseni Mountains magmatism with a particular association, i.e. the adakite-like rocks of Defant and Drummond (1990). The term "adakite" was defined as an intermediate to acid calc-alkaline rock characterized by high Al_2O_3 and Sr, low Y and HREE, and MORB-like Sr and Nd isotopic signature. Many of the younger calcalkaline rocks and all the alkaline rocks of the Apuseni Mountains plot at the edge of the adakite field (Fig. 6) as defined by Defant and Drummond (1990). In the following we will use the term adakite-like as a descriptive term, without genetic connotation.

Incompatible trace element distribution, normalized to N-MORB (Sun and McDonough, 1989), is displayed in Fig. 7. The patterns are typical for subduction-related magmatic rocks in modern continental and island arcs, with obvious negative spikes of Nb, P and Ti, and a strong positive Pb spike (Wilson, 1989). Most of the Săcărâmb, Baia de Arieş (younger than 10 Ma), Deva and Uroi samples show higher incompatible element concentrations and a Sr spike (Fig. 7). With the exception of Pb, the Moigrad andesite is similar to the average incompatible trace element pattern of the Zarand-Brad-Zlatna samples. Compared to other Carpathian Neogene volcanic rocks, trace element patterns in samples from the Zarand-Brad-Zlatna are similar to those from the Gutâi Mountains (Kovacs, 1998), Ukraine (Seghedi et al., 2001) and the Călimani-Gurghiu-Harghita volcanic chain (Mason et al., 1996).

REE geochemistry

Twelve samples of Apuseni Mountains Neogene volcanic rocks have been analyzed for REE. The results, along with some calculated parameters, are given in Table 3. Chondrite-normalized REE patterns, using the values of Sun and McDonough (1989), are relatively smooth and slightly concave for most of the analyzed rocks (Fig. 8). The most basic rocks (the Detunata basaltic andesites) have the smoothest patterns with no Eu anomaly. The Moigrad andesite is strikingly similar to the Detunata sample. Eu anomalies are absent or very low (>0.86), with one exception, 0.77 for one of the Zarand andesites (sample 5199, Table 3). Uroi and Zâmbrița alkaline rocks are different from the other rocks, displaying strong enrichment in LREE and important depletion of HREE. Generally the younger volcanics with higher-K content show higher LREE and a slight depletion in HREE.

A comparison with the Neogene volcanics of the Gutâi Mountains reveals a significant difference, with overall REE values being higher in the Gutâi Mountains (Kovacs, 1998) than in the Apuseni Mountains REE patterns in the Ukraine volcanics (Seghedi et al., 2001) and in the CălimaniE. Roşu et al.

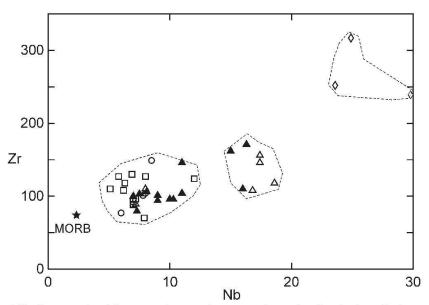


Fig. 4 Zr vs. Nb diagram for Neogene Apuseni magmatic rocks. Symbols as in legend of Fig. 3.

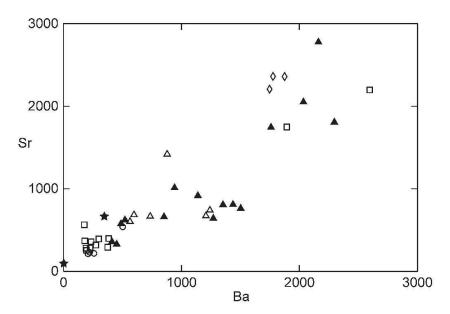


Fig. 5 Sr vs. Ba diagram for Apuseni magmatic rocks. Symbols as in legend of Fig. 3.

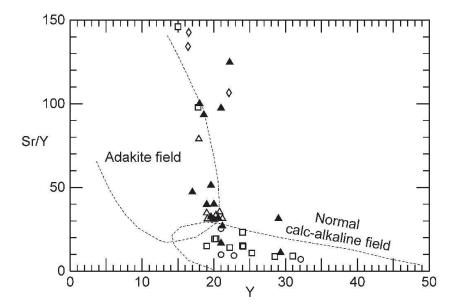


Fig. 6 Sr/Y vs. Y (Drummond and Defant, 1990) diagram discriminating between adakitic and normal calc-alkaline compositions. Symbols as in legend of Fig. 3.

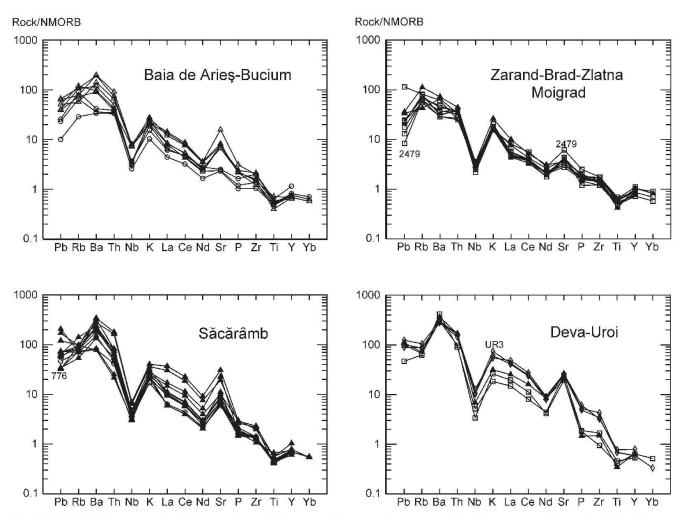


Fig. 7 N-MORB normalized trace element diagram for samples grouped in four areas: Baia de Arieș-Bucium; Zarand-Brad-Zlatna, Moigrad; Săcărâmb; Deva-Uroi. Normalizing coefficients from Sun and McDonough (1989). Symbols as in legend of Fig. 3.

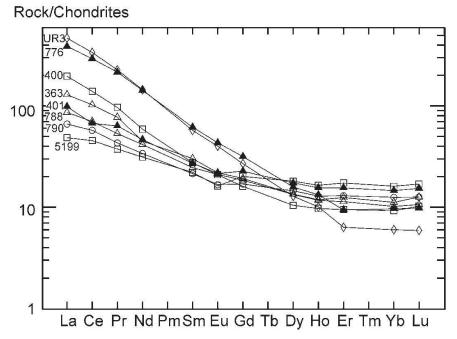


Fig. 8 Chondrite-normalized REE pattern for selected Apuseni Mountains magmatic rocks (Sun and McDonough, 1989). Symbols as in legend of Fig. 3.

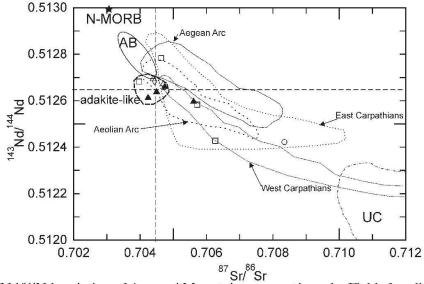


Fig. 9 ⁸⁷Sr/⁸⁶Sr vs. ¹⁴³Nd/¹⁴⁴Nd variation of Apuseni Mountains magmatic rocks. Fields for alkali basalts (AB) from Downes et al. (1995); for Upper Crust (UC) from Mason et al. (1996); for Aegean arc from Briqueu et al. (1986); for East Carpathians arc from Mason et al. (1996); for West Carpathians from Salters et al. 1988; for Aeolian arc from Ellam et al. (1988). Symbols as in legend of Fig. 3.

Gurghiu-Harghita volcanic chain (Mason et al., 1996) are roughly similar to most of the Apuseni Mountains rocks. Shoshonites and high-K rocks in the South Harghita rocks (Seghedi et al., 1987; Mason et al., 1996) have almost identical REE patterns to those of the Uroi and Zâmbrița trachyandesites.

Sr and Nd isotopes

Sr and Nd isotopic compositions (Table 2) are plotted in Fig. 9 along with regions of known calc-

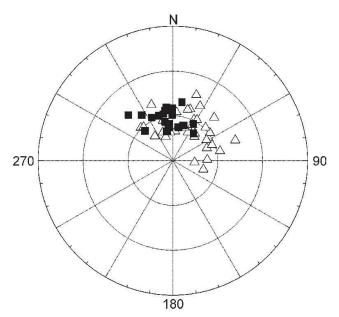


Fig. 10 Equal area projection of site-mean directions for all sampled Neogene volcanic rocks. Reversed magnetizations were inverted through the origin; so all directions are plotted in the lower hemisphere. Symbols: open triangles—common calc-alkaline; black squares—adakite-like rocks.

alkaline affinity (Aegean arc, Aeolian arc, East Carpathians, West Carpathians). The data suggest that adakite-like rocks plot at lower ⁸⁷Sr/⁸⁶Sr and higher ¹⁴³Nd/¹⁴⁴Nd ratios, around the Bulk Silicate Earth reservoir (Zindler and Hart, 1986), compared with normal calc-alkaline samples, which are much more scattered. The oldest measured rock (790) has higher ⁸⁷Sr/⁸⁶Sr and lower ¹⁴³Nd/ ¹⁴⁴Nd (Fig. 9).

Paleomagnetic data

Previous paleomagnetic data (Pătrașcu et al., 1992, 1994; Panaiotu, 1998) show that large areas from the Transylvanian basin, Apuseni Mountains and Southern Carpathians suffered a post-Eocene northward transport and a large clockwise rotation. Recent paleomagnetic studies on the Miocene volcanic rocks from the Apuseni Mountains (Panaiotu, 1998, 1999) combined with the new K-Ar data yield further constraints on the timing of the rotation.

Stable paleomagnetic directions from 65 sites (Fig. 10) are characterized by a mean inclination around 65° and a dispersion of declinations from the mean direction recorded in the Late Cretaceous magmatic rocks (around 80°) toward the north. Figure 11 shows the declination of sites sampled both for paleomagnetism and K-Ar ages. A gradual change of declinations through time shows that most of the Tertiary clockwise rotations were very fast: around 70° between 14.5 Ma and 12 Ma. Calc-alkaline volcanism took place during this rotation. The adakite-like magmatism (with some exception in Deva and Săcă-

râmb areas) roughly came after the cessation of the large clockwise rotation.

Clockwise rotation in the Tisia block started after collision of the northern part of the Alcapa block with the European continental margin at about 16 Ma (Panaiotu, 1998). Collision provided the local causes for both a very rapid migration to the east of the slab's hinge and slab detachment, which then started to migrate eastward. This fast rotation corresponds to a period of strike-slip faulting with the accommodation of extension through pull-apart structures in the Pannonian Basin (Matenco, 1997; Fodor et al., 1999) and to extremely rapid Middle Miocene depocentre shift (around 500 km between 15.5 Ma and 11.5 Ma) coupled with a change in direction of the Carpathian foredeep depocentre migration (Meulenkamp et al., 1996). The paleomagnetic results show that the Miocene volcanism from the Apuseni Mountains took place in a very dynamic rotational setting.

Discussions and conclusions

Magmatism in the Apuseni Mountains shows specific geochemical peculiarities which vary with age, e.g. a general increase of Na₂O+K₂O, P₂O₅, Mg#, Nb, ¹⁴⁴Nd/¹⁴³Nd and decrease of ⁸⁷Sr/⁸⁶Sr ratio, suggesting more alkaline and at the same time more primitive sources (Szakács et al., 1999; Roşu et al., 2001). Petrographic and geochemical compositions of the Apuseni Mountains rocks do not satisfy the criteria for identifying significant fractionation processes (e.g. narrow SiO₂ interval, lack of Eu anomaly, lower Sr and higher Nd isotope ratios for younger magmatic products). Most of the rocks plot in the andesitic field, with few basaltic andesites, and in addition they show (according to their high Sr/Y ratio) an adakitic-like character for most of the rocks younger than 12.5 Ma.

The common (non-adakitic) calc-alkaline rocks have high ⁸⁷Sr/⁸⁶Sr for the older rocks, suggesting that in the initial stages of magma generation either a larger amount of assimilation-fractional crystallization (AFC) occurred in intermediary magma chambers or the source had a higher initial ⁸⁷Sr/⁸⁶Sr (Fig. 12). This observation can be seen at a regional and at local scale in each volcano-intrusive structure, suggesting that there are specific relationships with age, which suggest a higher ⁸⁷Sr/⁸⁶Sr ratio for the Rosia Montană-Bucium and Zarand-Brad areas. On the other hand, high Ba/La ratios (Fig. 13), as well as high Ba/TiO₂ (Fig. 12), Ba/Nb and Th/Nb ratios suggest significant fluid involvement during magma generation, especially after 12 Ma, indicating the onset of the conditions required for the generation of adakitic-like magmas. The variable Ba/La ratio for the rocks of the same age interval (especially for the 12–10 Ma group) also suggests variable fluid involvement in magma generation (Fig. 12), which would characterize a heterogeneous, variably fluid-rich source, probably the lower crust or upper lithospheric mantle, and not asthenosphere, which normally is much more homogeneous. The observed temporal changes in source composition may have resulted from variability in the intrinsic composition of the source, compatible with a lower crust and/or mantle lithosphere origin. Also, the presence of garnet-bearing andesites in the Apuseni area (not analyzed here), along with variable depletion in HREE of some of the analyzed samples (suggesting some garnet and/or amphibole removal) requires a deep-seated hydrous source and rapid ascent to the surface along deep-seated faults in a tensional stress regime, as

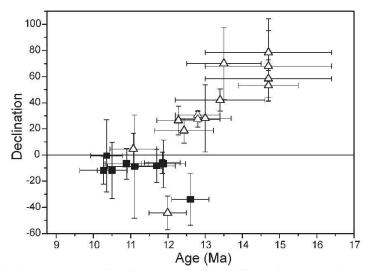


Fig. 11 Declination versus age for sites sampled both for paleomagnetism and K–Ar ages.

suggested by Harangi et al. (2001) for such rocks. However, variable and higher Nb and Nb/Y ratios in younger rocks (towards the OIB field) also suggest involvement of the asthenosphere in magma generation, probably via mixing with lower crust/ mantle lithosphere-derived magmas (Fig. 13). This is most obvious for the magmas generated between 10–7.4 Ma and for the youngest alkaline rocks (1.6 Ma), suggesting a higher degree of involvement of asthenospheric (OIB-like) melts for the younger products, along with a still important hydrated source.

Based on K-Ar determinations and stratigraphic data, the Neogene magmatic activity in the Apuseni Mountains occurred between 14.7 and 7.4 Ma and (after a long gap) at around 1.6 Ma. The relationships between Miocene magmatism and extensional tectonics thereby, are of prime importance. Geodynamic conditions were not related to contemporaneous subduction, as the area was situated in a continental block affected by transtensional tectonics, which generated horsts and grabens and narrow sedimentary basins. As a consequence the magmas were derived initially from a source situated at the crust-lithospheric mantle boundary (low-Nb) and later from uprising asthenosphere (high-Nb, low ⁸⁷Sr/⁸⁶Sr ratio), as suggested by isotopic and trace element data. Higher ⁸⁷Sr/⁸⁶Sr ratios occur in the older rocks (>13 Ma), whereas younger ones have lower values. Thus upper crustal contamination was notable only in the initial stages and unimportant, as well as fractional crystallization processes, in later stages.

The lithospheric source must have been particularly rich in fluids. High LILE contents of the magmas favour a source-enrichment by subduc-

tion processes, in an old tectonic event and/or during the Eocene-Miocene subduction, prior to initiation of rollback processes in the front of the Carpathian subduction zone. The evolutionary trend from common calc-alkaline to adakite-like calc-alkaline and alkaline magmas is also largely variable in time and space and may have been a direct consequence of the extensional tectonic regime. Our preferred mechanism of magma generation is decompression melting facilitated by a transtensional tectonic regime (as suggested by Hooper et al., 1995; Hawkesworth et al., 1995; Wilson et al., 1997). Variable rotational movements between 40 and 15 Ma and mostly from 14 to 12 Ma may have accentuated the brittle tectonic and tensional stress field regime of the Apuseni part of the Tisia block and induced lower crust-lithosphere melting. Tensional fractures facilitated ascent of the early magmas, which experienced some fractionation and contamination in shallow magma chambers. Acceleration of the extensional regime favoured asthenospheric upwelling at the base of the lithosphere and as a consequence an increase in temperature, which created the necessary conditions for further adakite-like magma generation (fluid-present melting) of a fluid-rich upper lithospheric mantle or lower crustal source, but also mixing with asthenosphere-derived melts. This is one way to produce adakite-like magmas, the presence of which suggests derivation from high-pressure partial melting of either subducted oceanic crust or underplated or delaminated lower crustal basic material (Defant and Drummond, 1990; Martin, 1999; Xu et al., 2002).

The rotations between 14 Ma and 12 Ma facilitated the necessary pathway for emplacement of common calc-alkaline and then adakite-like calc-

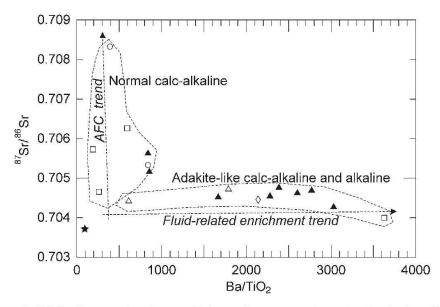


Fig. 12 ⁸⁷Sr/⁸⁶Sr vs. Ba/TiO₂ diagram for Apuseni Mountains magmatic rocks. Symbols as in legend of Fig. 3.

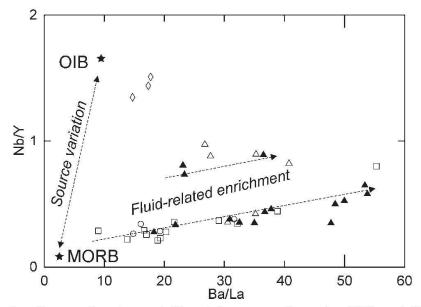


Fig. 13 Nb/Y vs. Ba/La diagram for Apuseni Mountains magmatic rocks. OIB and MORB from Sun and McDonough (1989). Symbols as in legend of Fig. 3.

alkaline and alkaline magmas after the end of clockwise rotation. The geochemical and isotopic features of the 12.5 Ma Moigrad andesite, situated much further to the north, suggest a similar magma genesis as for the common Apuseni calc-alkaline magmas, during important clockwise rotation. After ~12.5 Ma generation of the common calc-alkaline magmas declined in favour of adakite-like calc-alkaline and alkaline magmas. Trachyandesite generation after a gap of 6 Ma suggests a different tectonic setting, but also extensional, as it is contemporaneous with alkali-basaltic magmatism (2.5 Ma) (Downes et al., 1995) along the same South Transylvanian fault (Szakács and Seghedi, 1996). The geochemical and isotopic features of the trachyandesites suggest mixing of asthenospheric (low 87Sr/86Sr and high Nb) and lithospheric components, as the trachyandesites fall close to the adakite-like field.

The most important petrogenetic process involved in magma generation in the Apuseni Mountains is probably variable degrees of partial melting of a heterogeneous source, which was isotopically depleted, but enriched in incompatible elements. The initial crustal contamination and insignificant fractional crystallization processes is characteristic for an initial storage of the magmas in the crust. Further rapid ascent of magmas was favoured by the increasingly extensional regime in which the magmatic province evolved. Although dominantly calc-alkaline, extension-related magmatism in the Apuseni Mountains is associated with minor alkaline magmas, which occur late in the magmatic sequence, suggesting an asthenospheric source beneath the attenuated lithosphere or a decrease in the degree of melting at the end of extensional processes.

Our petrogenetic model, which suggests a fluid-rich upper lithospheric source, supports the unique metallogenetic features of the Apuseni area characterized by numerous porphyry copper-gold deposits (although many sub-economic class), base metal, world-class gold deposits and rich smaller deposits showing an uncommon density of ore bodies (Udubaşa et al., 2001).

Acknowledgements

The Geological Institute of Romania is thanked for support for fieldwork and sample collection. We are grateful to the Royal Society (U.K.) for financial support. The University of London Intercollegiate Research Service and a grant from Birkbeck College Research Fund made the analytical work possible. We thank Mathew Thirlwall, Giz Mariner, Claire Grater and Gerry Ingram for their technical assistance with geochemical analyses. Paleomagnetic work was supported by CNCSIS and NATO Linkage Grant 960161 and K–Ar ages by Institute of Nuclear Research of the Hungarian Academy of Sciences. The form of this paper has benefited from discussions held during GEODE meetings, funded by the European Science Foundation and from comments of Dr. L.J. Drew and an anonymous reviewer.

References

- Alderton, D.H.M., Thirlwall, M.F. and Baker, J.A. (1998): Hydrothermal alteration associated with gold mineralization in the southern Apuseni Mountains, Romania: preliminary Sr isotopic data. *Mineralium Deposita* 33, 520–523.
- Alderton, D.H.M. and Fallick, A.E. (2000): The nature and genesis of gold-silver-tellurium mineralization in the Metaliferi Mountains of western România. *Econ. Geol.* **95**, 495–516.

- Balintoni, I. (1994): Structure of the Apuseni Mountains. *Rom. J. Tect. Reg. Geol.* **75/2** (ALCAPA II Field Guide Book), 9–14.
- Balintoni, I. (1997): Geotectonics of the metamorphic fields from Romania (in Romanian). Editura Carpatica, Cluj-Napoca, 176 pp.
- patica, Cluj-Napoca, 176 pp. Balintoni, I. and Vlad, S. (1998): Tertiary magmatism in the Apuseni Mountains and related tectonic setting. *Studia Univ. Babeş-Bolyai*, Geologie IX, 1–11.
- Balogh, Kad. (1985): K/Ar dating of Neogene volcanic activity in Hungary: Experimental technique, experiences and methods of chronological studies. ATOMIKI report, Debrecen D/1, 277–288.
- Berza, T., Constantinescu, E. and Vlad, S. (1998): Upper Cretaceous magmatic series and associated mineralisation in the Carpathian-Balkan orogen. <u>*Resource*</u> Geology 48(4), 291–306.
- Bleahu, M. (1974): Subduction zones from Romanian Carpathians (in Romanian). D. S. Inst. Geol. LX/5, 5–25.
- Boccaleti, M., Manetti, P. and Peltz, S. (1973): Evolution of the Upper Cretaceous and Cenozoic magmatism in the Carpathian Arc: Geodynamic significance. *Mem. Soc. Geol. Ital.*, Pisa, **XII**, 267–277.
- Boștinescu, S. and Savu, H. (1996): On the high Ba and Sr Deva andesites from the Mureș culoir. *Rom. J. Petrol.* **77**,97–106.
- Borcoş, M., Bratosin, I., Colios, E. and Ianc, R. (1972): Petrogenetic and geochemical observation on the Neogene volcanics from the second cycle of the Metaliferi Mountains (in Romanian). D. S. Inst. Geol. LVIII/1, 107–142.
- Briqueu, L., Javoy, M., Lancelot, J.R. and Tatsumoto, M. (1986): Isotope geochemistry of recent magmatism in the Aegean arc: Sr, Nd, Hf, and O isotopic ratios in the lavas of Milos Santorini - geodynamic implications. *Earth Planet. Sci. Lett.* 80, 41–54.
- Cioflica, G., Istrate, G., Popescu, G. and Udubaşa, G. (1966): New results about the age of volcanic products from Hărțăgani-Trestia areas in Metaliferi Mountains (in Romanian). *St. cerc. Geol. Geogr.*, Seria Geologie **11/1**, 171–182.
- ria Geologie **11/1**, 171–182. Ciulavu, D. (1999): Tertiary tectonics of the Transylvanian basin. PhD Thesis, Vrije Universiteit, Faculty of Earth Sciences, Amsterdam, 154 pp.
- Csontos, L., Nagymarosy, A., Horvath, F. and Kovac, M. (1992): Tertiary evolution of the Intra-Carpathian area; a model. *Tectonophysics* **208**, 221–241. Csontos, L. (1995): Tertiary tectonic evolution of the In-
- Csontos, L. (1995): Tertiary tectonic evolution of the Intra-Carpathian area: a review. *Acta Vulcanologica* 7/ 2, 1–13.
- Defant, M.J. and Drummond, M.S. (1990): Derivation of slab arc magmas by melting of young subducted lithosphere. *Nature* **347**, 662–665.
- Downes, H., Seghedi, I., Szakács, A., Dobosi, G., James, D.E., Vaselli, O., Rigby, I.J., Ingram, G.A., Rex, D. and Pécskay, Z. (1995): Petrology and geochemistry of the late Tertiary-Quaternary mafic alkaline volcanism in Romania. *Lithos* 35, 65–81.
- canism in Romania. *Lithos* 35, 65–81.
 Ellam, R.M., Menzies, M.A., Hawkesworth, C.J., Leeman, W.P., Rossi, M. and Serri, G. (1988): The transition from calc-alkaline to potassic orogenic magmatism in the Aeolian Islands, Southern Italy. *Bull. Volcanology* 50, 386–398.
- Fisher, N.I., Lewis, T. and Embleton, B.J.J. (1987): Statistical analyses of spherical data. Cambridge, London, 329 pp.
- Fodor, L., Csontos, L., Bada, G., Györfi, I. and Benkovics, L. (1999): Tertiary tectonic evolution of the Pannonian Basin system and neighbouring orogens: a new synthesis of paleostress data. In: Durand, B., Jolivet, L., Horváth, F., Séranne, M. (eds.): The Medi-

terranean Basins: Tertiary Extension within the Alpine Orogen. *Geol. Soc. London Spec. Publ.* **156**, 295–334.

- Harangi, S., Downes, H., Kosa, L., Szabo, C., Thirlwall, M.F., Mason P.R.D. and Mattey, D. (2001): Almandine garnet in calc-alkaline volcanic rocks of the Northern Pannonian Basin (Eastern-Central Europe): geochemistry, petrogenesis and geodynamic interpretations. J. Petrol. 42, 1813–1843.
- Hawkesworth, C., Turner, S., Gallagher, K., Hunter, A., Bradshaw, T. and Rogers, N. (1995): Calc-alkaline magmatism, lithospheric thinning and extension in the Basin and Range. J. Geophys. Res. 100(B7), 10271–10286.
- Hooper, P.R., Bailey, D.G. and McCarley Holder, G.A. (1995): Tertiary calc-alkaline magmatism associated with lithospheric extension in the Pacific Northwest. *J. Geophys. Res.* **100(B7)**, 10303–10319.
- J. Geophys. Res. 100(B7), 10303–10319. Ianovici, V., Giuşcă, D., Ghiţulescu, T.P., Borcoş, M., Lupu, M., Bleahu, M. and Savu, H. (1969): Geological evolution of the Metaliferi Mountains (in Romanian). Editura Academiei Române, București, 741 pp.
- Ianovići, V., Borcoş, M., Bleahu, M., Patrulius, D., Lupu, M., Dimitrescu, R. and Savu, H. (1976): Geology of the Apuseni Mountains (in Romanian). Editura Academiei Române, Bucureşti, 631 pp.
- Kirshvink, J.L. (1980): The least-squares line and plane and the analyses of paleomagnetic data. *Geophys. J. Roy. Astron. Soc.* 62, 699–718.
- Kovacs, M. (1998): Petrologic study of magmatic formations from the south-eastern part of the Gutâi Mountains (PhD thesis in Romanian), University of Bucharest, 224 pp.
- Le Bas, M.J., Le Maitre, R.W., Streckeisen, A. and Zanettin, B. (1986): A chemical classification of volcanic rocks based on the total alkali-silica diagram. *J. Petrol.* 27, 745–750.
- Lupu, M. (1976): The main tectonic features of the South Apuseni Mountains. *Rev. Roum. Geol. Geoph. Geogr.* 20(1), 21–25.
- Martin, H. (1999): Adakite magmatism: modern analogues of Archaean granitoids. *Lithos* 46, 411–429.
 Mason, P., Downes, H., Thirlwall, M.F., Seghedi, I., Sza-
- Mason, P., Downes, H., Thirlwall, M.F., Seghedi, I., Szakács, A., Lowry, D. and Mattey, D. (1996): Crustal assimilation as a major petrogenetic process in the East Carpathian Neogene and Quaternary continental margin arc. *Rom. J. Petrol.* 37(4), 927–959.
- nental margin arc. *Rom. J. Petrol.* **37(4)**, 927–959. Matenco, L.C. (1997): Tectonic evolution of the Outer Romanian Carpathians: constraints from kinematic analysis and flexural modelling. Ph.D. Thesis, Vrije Universiteit, Amsterdam, 160 pp.
- Universiteit, Amsterdam, 160 pp. Meulenkamp, J.E., Kovac, M. and Cicha, I. (1996): On late Oligocene to Pliocene depocenter migration and the evolution of the Carpathian-Pliocene system. *Tectonophysics* **266**, 301–317.
- Nicolae, T. (1995): Tectonic setting of the ophiolites from the South Apuseni Mountains: Magmatic Arc and Marginal Basin. *Rom. J. Tect. Reg. Geol.* **76**, 27–39.
- Panaiotu, C. (1998): Paleomagnetic constraints on the geodynamic history of Romania. In: Sledzinski, J. (ed.): Monograph of Southern Carpathians Warsaw Institute of Technology, Institute of Geodesy and Geodetic Astronomy, Warsaw. Reports on Geodesy 7(37), 49–71.
- Panaiotu, C. (1999): Paleomagnetic studies in Romania: tectonophysic implications. (PhD thesis in Romanian), University of Bucharest, 150 pp.
- Pătrașcu, Ş., Bleahu, M., Panaiotu, C. and Panaiotu, C.E. (1992): The paleomagnetism of the Upper Cretaceous magmatic rocks in the Banat area of South Carpathians: tectonic implications. *Tectonophysics* 213, 341–352.

- Pătrașcu, Ş., Panaiotu, C., Şeclăman, M. and Panaiotu, C.E. (1994): Timing of rotational motion of Apuseni Mountains (Romania): paleomagnetic data from Tertiary magmatic rocks. <u>*Tectonophysics*</u> 233, 163– 176.
- Pécskay, Z., Edelstein, O., Seghedi, I., Szakács, A., Kovacs, M., Crihan, M. and Bernad, A. (1995a): K–Ar datings of the Neogene–Quaternary calc-alkaline volcanic rocks in Romania. *Acta Vulcanologica* 7/2, 53–63.
- Pécskay, Z., Lexa, J., Szakács, A., Balogh, K., Seghedi, I., Konečny, V., Kovacs, M., Marton, E., Kaliciak, M., Szeky-Fux, V., Poka, T., Gyarmati, P., Edelstein, O., Roşu, E. and Zeč, B. (1995b): Space and Time Distribution of Neogene–Quaternary volcanism in the Carpatho - Pannonian Region. Acta Vulcanologica 7, 15–28.
- Pécskay, Z., Seghedi, I., Downes, H., Prychodko, M. and Mackiv, B. (2000): Geochronological and volcanological study of calc-alkaline volcanic rocks from Transcarpathia, SW Ukraine. <u>Geologica Carpathica</u> 51/2, 83–89.
- Rădulescu, D.P. and Săndulescu, M. (1973): The plate tectonics concept and the geological structure of the Carpathians. *Tectonophysics* 16, 155–161.
- Roşu, E., Ştefan, A., Andar, P., Iamandei, S., Iamandei, E., Stoian, M., Grabari, G., Tiepac, I., Alexe, V. and Udrescu, C. (1996): Geochemistry of the Neogene volcanics in the South Apuseni Mountains. An. Inst. Geol. Rom. 69, 233–235.
- Roşu, E., Pécskay, Z., Ştefan, A., Popescu, G., Panaiotu, C., Panaiotu, C.E. (1997): The evolution of the Neogene Volcanism in the Apuseni Mountains (Romania): constraints from new K-Ar data. <u>Geologica Carpathica 48/6</u>, 353–359.
- Roşu, E., Pécskay, Z., Panaiotu, C. and Panaiotu, C.E. (1998): Evolution of Neogene Volcanism in the Apuseni Mountains: geological, K–Ar and paleomagnetic data. Abstracts Volume, CBGA XVIth Congress, Vienna, p. 524.
- Roşu, E., Panaiotu, C., Pécskay, Z., Panaiotu, C.E. and Ivăşcanu, P.M. (2000): Neogene Magmatism in the Apuseni Mountains, Romania. Evolution and geochemical features. An. Inst. Geol. Rom. 72, 71–72.
- Roşu, E., Szakács, A., Downes, H., Seghedi, I., Pécskay, Z. and Panaiotu, C. (2001): The origin of Neogene calc-alkaline and alkaline magmas in the Apuseni Mountains, Romania: the adakite connection. *Rom. Jour. Min. Dep.* **79/2**, 3–23.
- Royden, L.H. (1988): Late Cenozoic tectonics of the Pannonian Basin System. In: L.H. Royden and F. Horvath (eds.): The Pannonian Basin: A study in Basin evolution. AAPG Memoir 45, 27–48.
- Basin evolution. AAPG Memoir 45, 27–48. Royden, L.H. and Burchfiel, B.C. (1989): Are systematic variations in thrust belt style related to boundary processes? (The Western Alps versus the Carpathians). Tectonics 8, 51–61.
- Salters, V.J.M., Hart, S.R. and Pantó, Gy. (1988): Origin of Late Cenozoic volcanic rocks of the Carpathian arc, Hungary. In: Royden, L.H. and Horváth, F. (eds.): The Pannonian Basin: A study in Basin evolution. AAPG Memoir 45, 279–292.
- Săndulescu, M. (1984): Geotectonica României (in Romanian). Editura Tehnică, București, 366 pp.
- Săndulescu, M. (1988): Cenozoic tectonic history of the Carpathians, In: Royden L. and Horváth, F. (eds.): The Pannonian Basin: A study in Basin evolution. AAPG Memoir 45, 17–25.
- Savu, H., Udrescu, C., Neacşu, V. and Stoian, M. (1993): The Quaternary basalt-andesitic rocks of Detunata (Apuseni Mountains) and their origin. *Rev. Roum. Geol.* 37, 9–20.

- Savu, H., Udrescu, C., Neacşu, V. and Stoian, M. (1994): The Quaternary quartz trachyandesite of Uroi (Mureş Valley): petrology, geochemistry and origin. *Rev. Roum. Geol.* 38, 9–23.
- Savu, H. (1996): A comparative study of the ophiolites obducted from two different segments of the Mures ocean "Normal" median ridge (Romania). *Rom. J. Petrol.* 77, 46–60.
- Savu, H. (2001): Geochemical aspects and origin of the continental adakitic rocks from the south Apuseni Mountains and the Mureş culoir, Romania. Proc. Rom. Acad., Series B, vol 3/2, 151–157.
- Savu, H. (2002): The Paleogene continental adakites from the Mures couloir, România. *Proc. Rom. Acad.*, Series B, vol 4/1, 23–27.
- Seghedi, I., Grabari, G., Ianc, R., Tănăsescu, A. and Vâjdea, E. (1986): Rb, Sr, Zr, Th, U, K distribution in the Neogene volcanics of the South Harghita Mountains. D. S. Inst. Geol. Geofiz. 70–71/1, 453–473.
- tains. D. S. Inst. Geol. Geofiz. 70–71/1, 453–473.
 Seghedi, I., Szakács, A., Udrescu, C., Stoian, M. and Grabari, G. (1987): Trace element geochemistry of the South Harghita volcanics (East Carpathians). Calc-alkaline and shoshonitic association. D. S. Inst. Geol. Geofiz. 72–73/1, 381–397.
- Seghedi, I., Szakács, A. and Mason, P.R.D. (1995): Petrogenesis and magmatic evolution in the East Carpathians Neogene volcanic arc (Romania). Acta Vulcanologica 7/2, 135–145.
- Seghedi, I., Balintoni, I. and Szakács, A. (1998): Interplay of tectonics and Neogene post-collisional magmatism in the Intracarpathian area. *Lithos* 45, 483–499.
- Seghedi, I., Downes, H., Pécskay, Z., Thirlwall, M.F., Szakács, A., Prychodko, M. and Mattey, D. (2001): Magmagenesis in a subduction-related post-collisional volcanic arc segment: the Ukrainian Carpathians. *Lithos* 57, 237–262.
- Stan, N. (1987): Upper Carboniferous and Permian volcanics from România. In: Flügel, H.W., Sassi, F.P. and Grecula, P. (eds.): Prevariscan and Variscan events in the Alpine-Mediteranean belt. Mineralia Slovaca-Monography, Alfa Publisher, Bratislava, 445–456.
- Ştefan, A. (1986) Eocretaceous granitoids from the South Apuseni. D. S. Inst. Geol. Geofiz. 70–71/1,229– 241.
- Stefan, A., Rusu, A., Bratosin, I. and Colios, E. (1986): Petrological study of the alpine magmatites in the link zone between the Apuseni Mountains and the Oas-Gutai-Tibles Volcanic Chain. D. S. Inst. Geol. Geofiz. 70–71/1, 243–262.
- Ştefan, A., Roşu, E., Andăr, A., Robu, L., Robu, N., Bratosin, I., Grabari, G., Stoian, M., Vâjdea E. and Colios, E. (1992): Petrological and geochemical features of banatitic magmatites in northern Apuseni Mountains. *Rom. J. Petrol.* **75**, 97–115.
- Steiger, R.H. and Jäger, E. (1977): Subcommission on geochronology: convention on the use of decay constant in geo- and cosmochronology. *Earth Planet. Sci. Lett.* 36, 359–362.
- Szakács, A. and Seghedi, I. (1996): Geotectonic setting of Late Cenozoic shoshonites in Romania. 30th International Geological Congress, Beijing, China, Abstracts, Vol. 2, p. 350
 Szakács, A., Rosu, E., Downes, H., Seghedi, I. and Péc-
- Szakács, A., Roşu, E., Downes, H., Seghedi, I. and Pécskay, Z. (1999): Relation between geochemical features and age of the neogene volcanic rocks in the Apuseni Mountains, Romania. *Rom. J. Tect. Reg. Geol.* 77/1, Abstract, p. 36.
- Sun, S.S. and McDonough, W.F. (1989): Chemical and isotopic systematics of oceanic basalts: implication for mantle composition and processes. In: Saunders, A.D. and Norry, M.J. (eds.): Magmatism in the ocean basins. *Geol. Soc. Lond. Spec. Publ.* 42, 313–345.

- Thirlwall, M.F. (1991): Long-term reproducibility of multicollector Sr and Nd isotope ratio analyses. Chemical Geology, Isotope Geoscience Section 94, 85-104.
- Udubaşa, G., Roşu, E., Seghedi, I. and Ivăşcanu, M.P. (2001): The "Golden quadrangle" in the Metaliferi Mountains, Romania: what does this really mean? *Rom. Jour. Min. Dep.* **79/2**, 24–34. Zindler, A. and Hart, S.R. (1986): Chemical geodyna-
- mics. Ann. Rev. Earth Planet. Sci. 14, 493-571.
- Walsh, J.N., Buckley, F. and Barker, J. (1981): The simultaneous determination of the REE in rocks using inductively coupled plasma source spectrometer. *Chemical Geology* **33**, 141–153. Wilson, M. (1989): Igneous Petrogenesis, a global tec-
- tonic approach. Chapman and Hall, London, 466 pp.

- Wilson, M., Tankut, A. and Guleč, N. (1997): Tertiary volcanism of the Galatia province, north-west Central Anatolia, Turkey. *Lithos* 42, 105–121.
- Xu, J.F., Shinjo, R., Detant, M.J., Wang, Q. and Rapp, R.P. (2002): Origin of Mesozoic adakitic intrusive rocks in the Ningzhen area of east China: partial melting of delaminated lower continental crust? Geology 30, 1111-1114.

Received 25 July 2003 Accepted in revised form 29 March 2004 Editorial handling: T. Driesner